





Last Chance Survival Simulation Workshop









Last Chance Survival Simulation Workshop

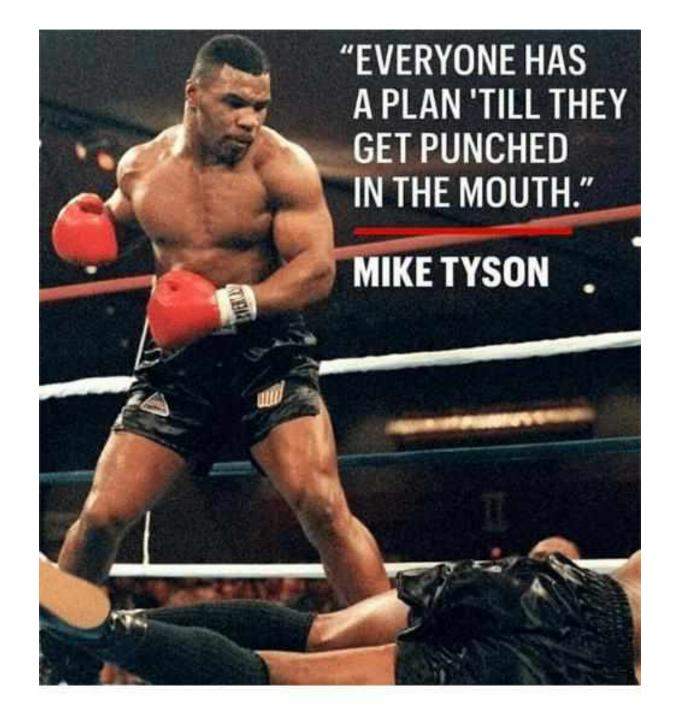
Addressing the need for enhanced evacuation and survival training



Who is going to save my dog?

This course addresses the need for civilian last chance survival and awareness.

- Tip of the spear for SB-99 (2019).
- Deferring risk is not the job of public safety.
- This is not "stay and fight".







What to do if Trapped

ARE YOU READY TO GO? BROCHURE



Download the Wildfire is Coming, Are You Ready to Go! ☐ brochure to get your home ready for wildfire. 4. Locate your pets and take them with you.

When to Evacuate

Leave as soon as evacuation is recommended by fire officials to avoid being caught in fire, smoke or road congestion. Don't wait to be ordered by authorities to leave. Evacuating the forest fire area early also helps firefighters keep roads clear of congestion, and lets them move more freely to do their job. In an intense wildfire, they will not have time to knock on every door. If you are advised to leave, don't hesitate!

- Officials will determine the areas to be evacuated and escape routes to use depending upon the fire's location, behavior, winds, terrain, etc.
- Law enforcement agencies are typically responsible for enforcing an evacuation order. Follow their directions promptly.
- You will be advised of potential evacuations as early as possible. You must take the initiative to stay
 informed and aware. Listen to your radio/TV for announcements from law enforcement and
 emergency personnel.
- You may be directed to temporary assembly areas to await transfer to a safe location.

The terms "Order" and "Warning" are used to describe evacuation guidance. However, local jurisdictions may use other terminology such as "Precautionary" and "Immediate Threat." These terms are used to alert you to the significance of the danger. All evacuation instructions provided by officials should be followed immediately for your safety.













649

Shares

@









PREPARE FOR WILDFIRE

READY, SET, GO!

GET READY

GET SET

GO! EVACUATION GUIDE

Pre-Evacuation Preparation Steps

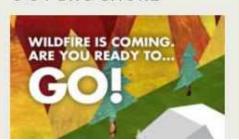
Power Outage Information

Evacuation Steps

Animal Evacuation

What to do if Trapped

ARE YOU READY TO GO? BROCHURE



WHAT TO DO IF YOU BECOME TRAPPED NEAR A WILDFIRE

While in your vehicle:

- Stay calm.
- Park your vehicle in an area clear of vegetation.
- Close all vehicle windows and vents.
- · Cover yourself with wool blanket or jacket.
- Lie on vehicle floor.
- Use your cell phone to advise officials—call 911.

While on foot:

- Stay calm.
- · Go to an area clear of vegetation, a ditch or depression on level ground if possible.
- Lie face down, cover up your body.
- Use your cell phone to advise officials—call 911.

While in your home:









Field Marshal Helmuth von Moltke, Chief of Staff of the Prussian Army between 1857 and 1888, was the first military leader to recognize that one commanding officer from a central position on the battlefield could no longer direct military formations.

He understood that the operational environment, including new technologies, imposed a different command philosophy on strategic, operational and tactical levels.

What are the elements of a wildfire?

- Fuel things that burn, including your clothes
- Topography- the shape of the mountain-canyons
- Weather wind, humidity, temperature

Alignment of these three...



Case Studies: Life and Death in the WUI


Evaluate fuel, weather, topography, last chance survival areas.

George and Lynne Powell (and company), Sonoma 2017



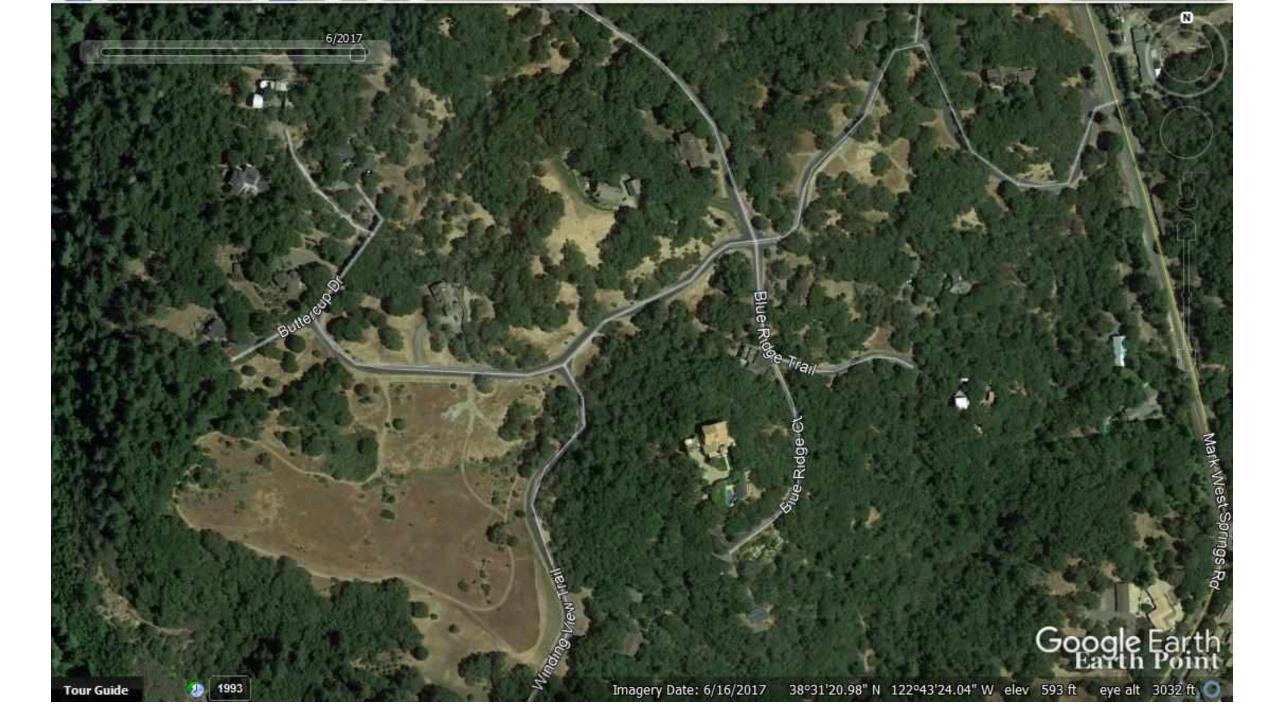


















Irene Lopez and Mario Monte, Sonoma 2017



System Complexity



- Air speed
- Artificial Horizon
- Altimeter
- Turn indicator
- Heading
- Vertical speed

Complex system broken down into comprehensible bites.



Complexity and Coupling



Highly complex
Loose coupling
Can function independently
Margin for error?



Highly complex
Tight coupling
Can NOT function independently
Margin for error?

Analytical decision-making



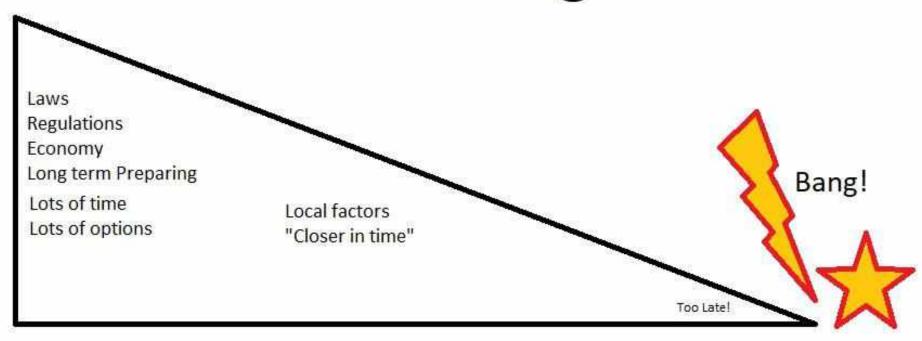
Recognition based decision making

Sometimes called "intuitive decision making" or "gut feeling".

Example: Klein/Gladwell - Story of Boston basement/fuel oil/kitchen fire



"Time Wedge"



Time+ ability to "steer the boat"

Lt. Col Thiele (USMC-Ret.)

Several distinct era of warfare

- Attrition warfare- Currently the majority of campaign fires (Think WW1 - Vietnam)
- Maneuver warfare- We see some elements especially initial attack.
 (Outpacing and surprising the opponent, attacking critical components of the system)
- Ideological warfare- Changing the expectations of the FD and public. (think Smokey Bear).
- What is the relevance to civilian fire training? "If you are a big tree, I am a small axe." Bob Marley

Objectives, Strategy, Tactics

(In that order)

Objectives: The larger goal. "Escape to Ocean Beach", "Move to a grazed field", "Survive".

Strategy: Direct or Indirect. "Close to or though the fire", "far away from the fire".

Tactics: The specific action you do to achieve the objective. "Clearing survivable space", "Delaying for the fire to pass or reduce".

Tactical Maneuver:

Movement by forces to gain "advantageous position relative to the enemy*."

^{*}Fire is not our enemy.

^{*}What does advantageous look like?

Primary - escape
Alternate - escape
Contingency - escape/survive
Emergency - survive

Complexity and coupling? Offensive vs defensive

DRAW-D

Tactical Engagement Cards from civilian perspective

Ally Christensen, Cottonwood Fire, St. George UT, 2020

- Traveling from SLC to Henderson NV.
- Found herself trapped in a wildfire.
- Saw only one sign on freeway- "Fire ahead do not report", didn't think much about it.
- Smoke getting closer, traffic getting worse.
- People jumping out of their cars carrying children. People running and screaming.

What should you look for in a similar scenario?

- Places that are flat.
- Places with nothing to burn.
- Places that have already burned.
- Places that have less to burn.
- Duration of the burn? Grass vs large trees.
- Places where there are not other people panicking (a secondary threat).

Randy Rodgers, Coach US Ski Team, 1990's, on avoiding target fixation, "You must look for the openings between the trees, look for the openings and connect them."







What is your everyday dress? How does their choice of clothing affect the people in the previous video?

What to wear:

- Heavy jeans- not stretch jeans
- Long sleeve cotton shirt
- Workboots/hikers
- Silk, wool
- Wool blanket

AVOID:

- Synthetics, unless they are specialty FR- Nomex
- Wet bandanas











Paradise Fire

Is the grass greener on the other side?
Is the journey worth the risk?





Feather River Hospital

Tactical Maneuver
























Harris Fire, Joilet MT











Figure 7. A comparison of the inside and the outside of the Red Lodge Engine, from photos taken two weeks after the burnover. The comparison highlights that, even though riding out this event inside the engine was certainly miserable for Scott, he was in the safest possible position at that moment, and for that reason was able to escape this incident with no physical injuries.

Mr. and Mrs. Pascoe Sonoma 2017



























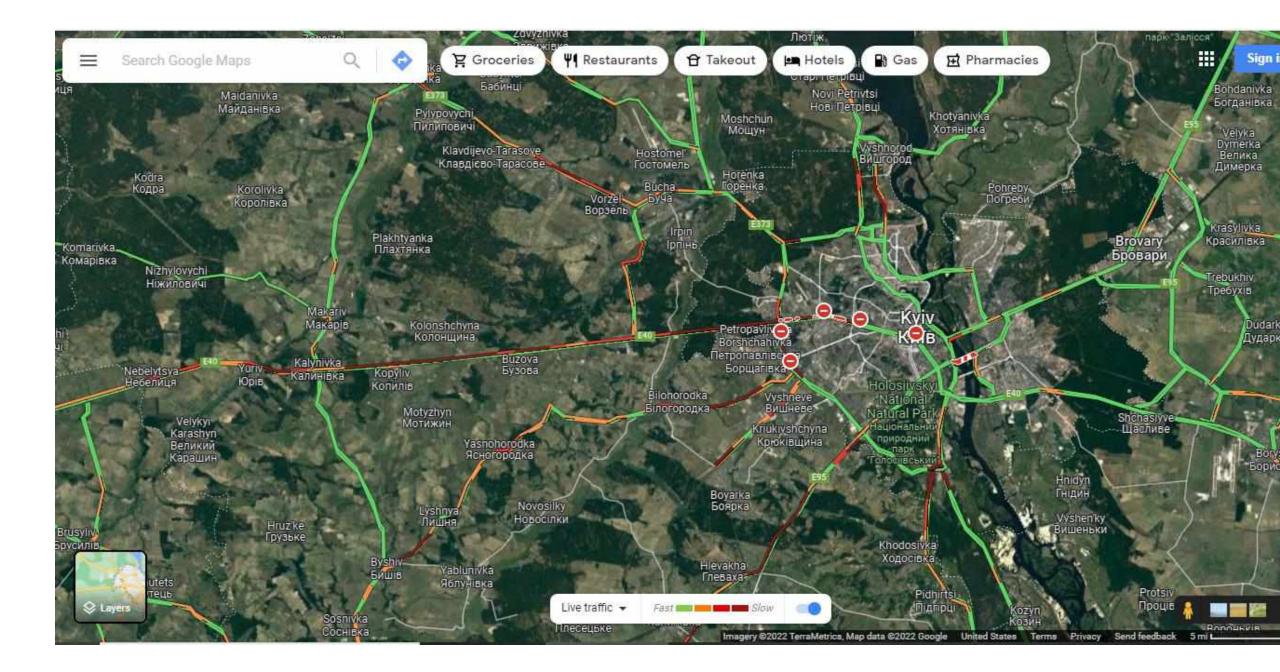




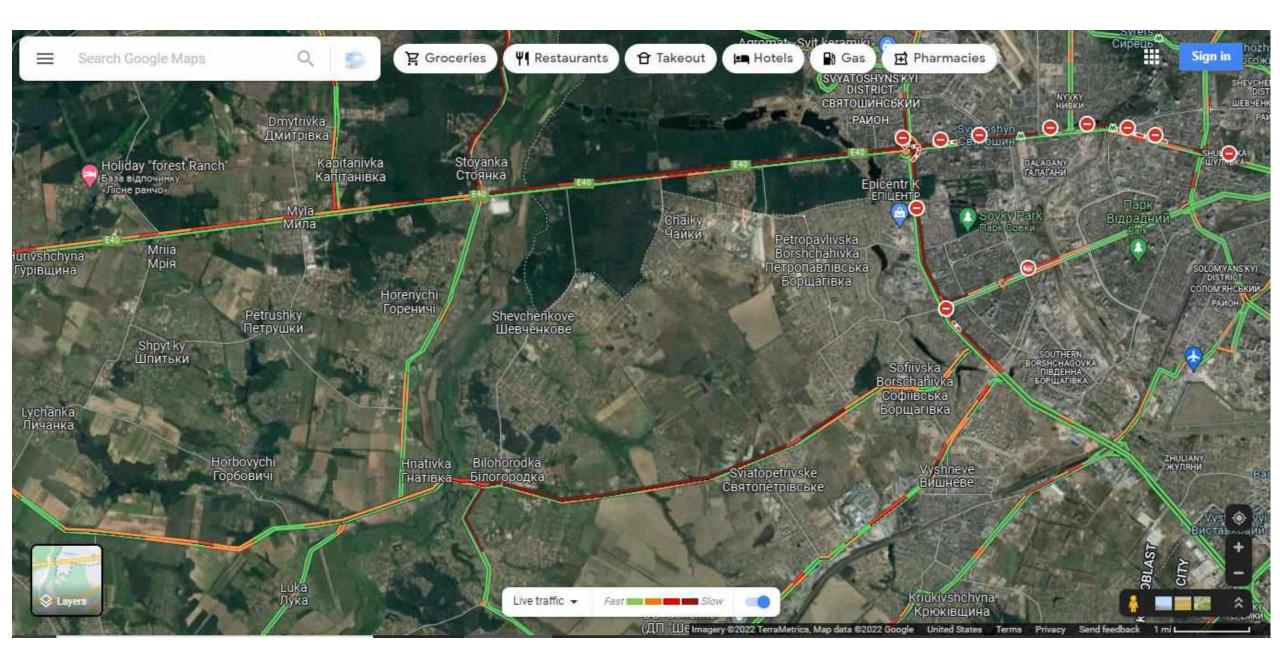


https://www.youtube.com/watch?v=d4lus6ePx8U&t=7s



















Big tree - Small axe

Principal of force-on-force

Be the Coyote



- Listen to authorities.
- However, the flow of information is often too slow/ changing too fast to be of much relevance.
- Intel is outdated by the time you get it!
- Your ability to project the significance of intel into the future.





What to do if Trapped

ARE YOU READY TO



Download the Wildfire is Coming, Are You Ready to Go! ☐ brochure to get your home ready for wildfire. 4. Locate your pets and take them with you.

When to Evacuate

Leave as soon as evacuation is recommended by fire officials to avoid being caught in fire, smoke or road congestion. Don't wait to be ordered by authorities to leave. Evacuating the forest fire area early also helps firefighters keep roads clear of congestion, and lets them move more freely to do their job. In an intense wildfire, they will not have time to knock on every door. If you are advised to leave, don't hesitate!

- Officials will determine the areas to be evacuated and escape routes to use depending upon the fire's location, behavior, winds, terrain, etc.
- Law enforcement agencies are typically responsible for enforcing an evacuation order. Follow their directions promptly.
- You will be advised of potential evacuations as early as possible. You must take the initiative to stay
 informed and aware. Listen to your radio/TV for announcements from law enforcement and
 emergency personnel.
- You may be directed to temporary assembly areas to await transfer to a safe location.

The terms "Order" and "Warning" are used to describe evacuation guidance. However, local jurisdictions may use other terminology such as "Precautionary" and "Immediate Threat." These terms are used to alert you to the significance of the danger. All evacuation instructions provided by officials should be followed immediately for your safety.











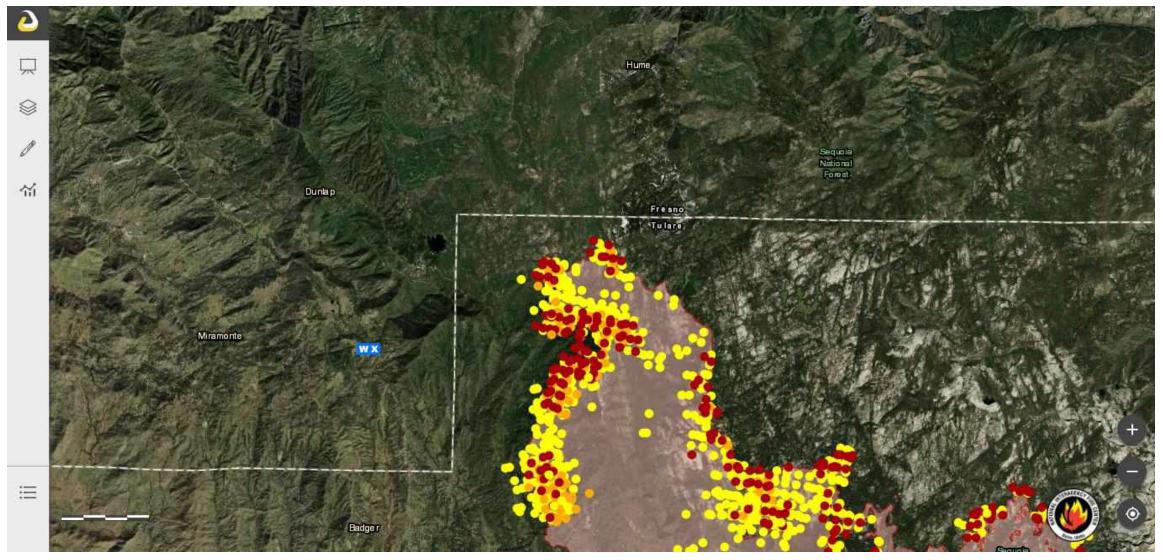
Open Source Intelligence (OSINT) Exercise

- Maps.nwcg.gov
- www.flightradar24.com
- Live traffic maps
- Cameras
- Radio scanner/ HAM
- Pulse point
- Twitter
- CHP CAD

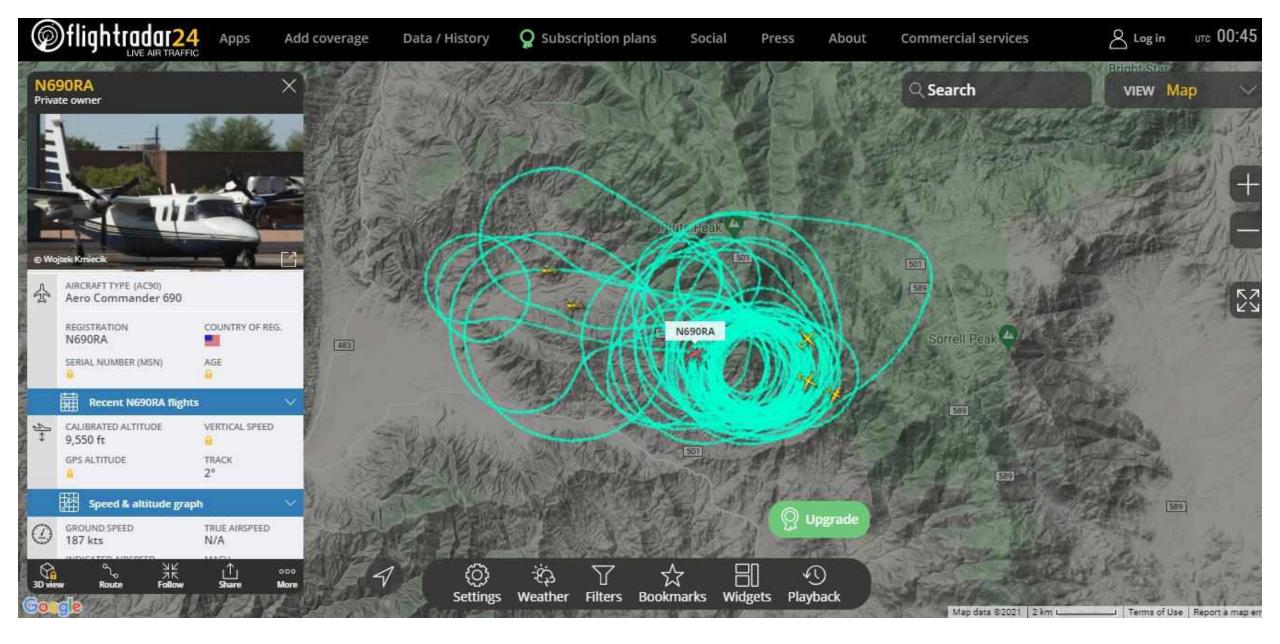
Maps.nwcg.gov



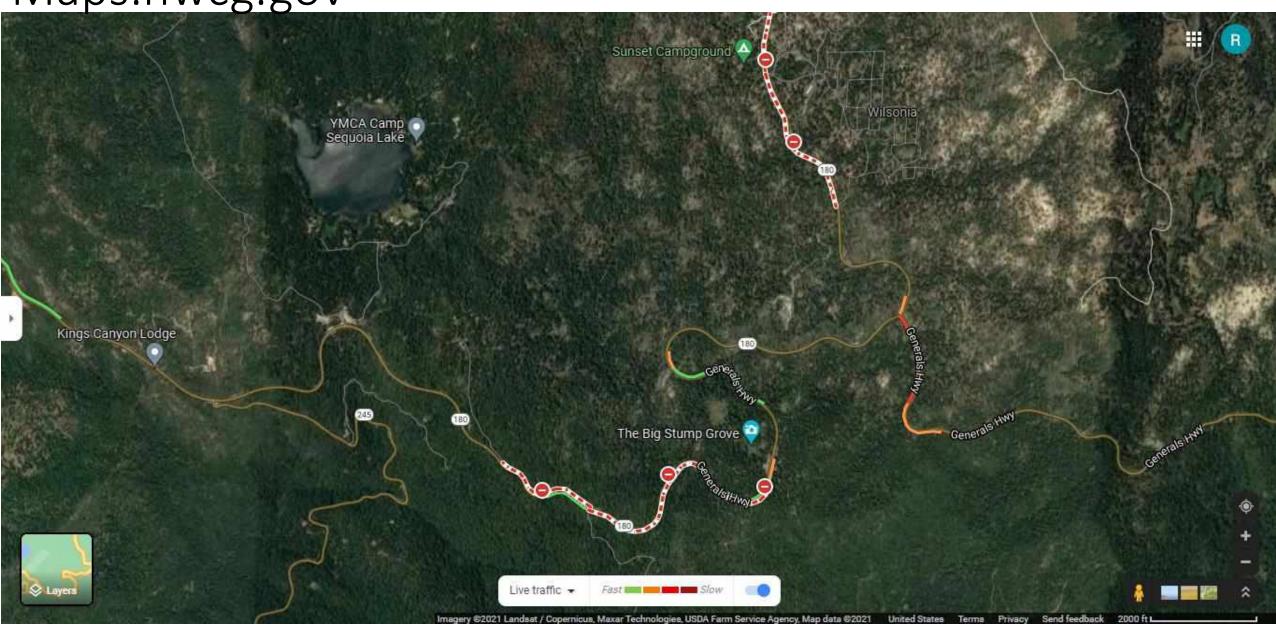
Maps.nwcg.gov



Flightradar24.com



Maps.nwcg.gov



Alertwildfire.org







Resources







CHP Traffic Incident Information Page

Border OK

Searches
Choose One V OK

Choose One

ОК

Updated as of 1/19/2022 11:20:38 AM

Border Communications Center

☐ Auto Refresh Off

Number of Incidents: 10

Details	No.	Time	Туре	Location	Location Desc.	Area
<u>Details</u>	00428	11:13 AM	Traffic Hazard	SR905 W 1805 N CON / 1805 N	WB TO NB	San Diego
<u>Details</u>	00426	11:10 AM	Hit and Run No Injuries	Central Ave / Bonita Rd		San Diego
<u>Details</u>	00427	11:09 AM	Hit and Run No Injuries	I5 N / Las Pulgas	I5 N LAS PULGAS	Oceanside
<u>Details</u>	00407	10:48 AM	Trfc Collision-No Inj	530 Iowa St		Oceanside
<u>Details</u>	00318	9:40 AM	Assist CT with Maintenance	I15 S / Clinton Keith	I15 S CLINTON KEITH	Temecula
<u>Details</u>	00236	8:14 AM	Assist CT with Maintenance	15/ Wall Move		
<u>Details</u>	00212	7:53 AM	Assist CT with Maintenance	Sr163 S / I8	SR163 S I8	San Diego
<u>Details</u>	00172	7:20 AM	Assist CT with Maintenance	Sr74 / Collier Ave		BC
<u>Details</u>	00166	7:17 AM	Assist CT with Maintenance	435 La Tortuga Dr - Ocn - Oceanside Chp Office (new)	UNTIL 1330	Oceanside
<u>Details</u>	00120	6:04 AM	Assist CT with Maintenance	Sr79 / Sr76		El Cajon

Incident: 00407 Type: Trfc Collision-No Inj Location: 530 Iowa St Loc Desc: Lat/Lon: 33.385796 -117.248052 Close

Detail Information

11:02 AM 2 [3] [Notification] [CHP]-Problem changed from 1183-Trfc Collision-Unkn Inj to 1182-Trfc Collision-No Inj by CHP

10:48 AM 1 [1] SOLO VEH VS A PARKED VEH

Unit Information

11:01 AM 3 Unit At Scene

10:50 AM 2 Unit Enroute


10:50 AM 1 Unit Assigned

UV5R

\$25



Green text vs blue text (data)





Breeching Tools - Gates and Fences

Chainlink Barbed wire Padlock











Breeching continued

Attack the weakest part of the system.







Live Field Simulation

- Review and/or activate your emergency wildfire plan - based off Ready Set Go.
- The boundaries?
- Time limit: Travel on your primary route for 2-3 songs, then travel on your alternate route for 2-3 songs. What is your contingency/emergency if you can't escape the area?

Tips for the Live Field Simulation

- Safety talk vehicular traffic will be most dangerous, respect private property, adhere to traffic rules.
- Document your journey with photos and locations- maintain your logbook.
- Utilize open source intel (google maps satellite, flight radar 24, scanner, VHF).
- Play along with the sim, treat it as real.

Thank you for attending the Last Chance Survival Simulation Workshop!

Be the Coyote.

